CITY of ALBUQUERQUE TWENTY FOURTH COUNCIL

COUNCIL BILL NO. R-21-230 **ENACTMENT NO. SPONSORED BY:** Diane G. Gibson and Isaac Benton 1 RESOLUTION 2 DESIGNATING THE MENAUL METROPOLITAN REDEVELOPMENT AREA, 3 MAKING CERTAIN FINDINGS AND CONCLUSIONS PURSUANT TO THE 4 METROPOLITAN REDEVELOPMENT CODE, AND AUTHORIZING AND 5 DIRECTING THE CITY TO PREPARE A METROPOLITAN REDEVELOPMENT 6 PLAN FOR THE MENAUL METROPOLITAN REDEVELOPMENT AREA. 7 WHEREAS, Section 3-60A-7 NMSA 1978 of the MR Code states: "No local 8 government shall exercise any of the powers conferred upon local 9 governments by the Redevelopment Law until the local government has 10 adopted a resolution finding that: Deletion 11 A. one or more slum area or blighted areas exist in the local government's Bracketed/Underscored Material] - New 12 jurisdiction; and B. the rehabilitation, conservation, slum clearance, redevelopment or development, or a combination thereof, of and in such area is necessary in the interest of the public health, safety, morals or welfare of the residents of the local government's jurisdiction"; and WHEREAS, the City of Albuquerque ("City") and the Metropolitan Redevelopment Agency ("MRA") of the City and their employees and agents, have for some time, engaged in a study of blighted areas within the City and have submitted their findings and conclusions concerning the area detailed in the Menaul Metropolitan Redevelopment Area ("Menaul MR Area") Designation 22 Report, which is attached as Exhibit B to this Resolution and incorporated 23 herein by reference; and 24 WHEREAS, pursuant to Section 3-60A-8(A) NMSA 1978 of the MR Code, the 25 Council caused to be published in the Albuquerque Journal, a newspaper of

26

19

20

21

22

23

24

25

26

27

28

29

30

31

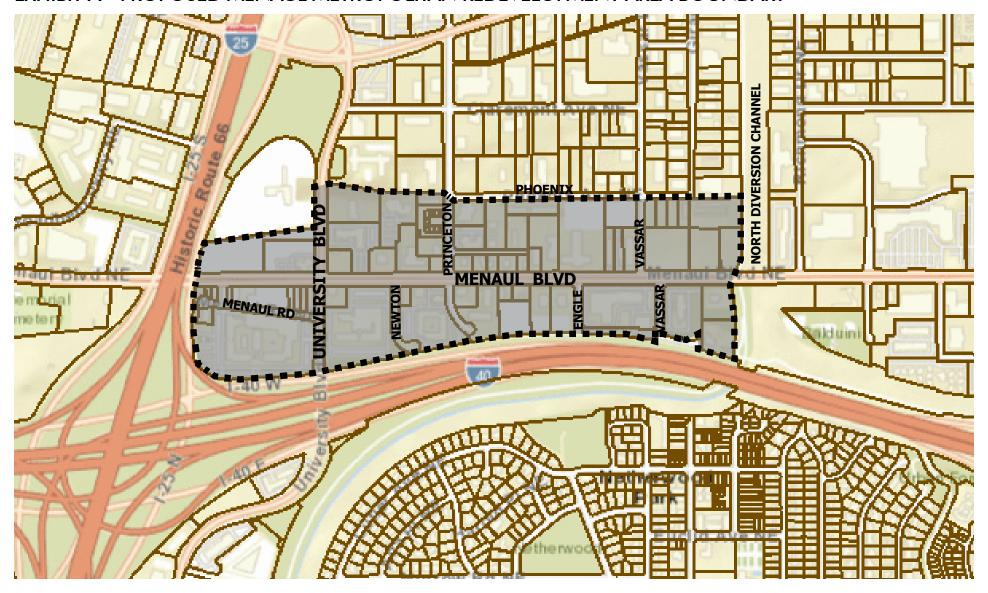
32

- 1 Menaul MR Area and the date, time and place where the Council will hold a
- 2 public hearing to consider the adoption of this Resolution and such notice
- 3 was published twice with the last publication at least twenty days prior to the
- 4 Council hearing; and
- 5 WHEREAS, the Council has considered the Designation Report, including
- 6 Findings, Determinations, and Conclusions in addition to the questions and
- 7 comments submitted by members of the public concerning the proposed
- 8 Menaul MR Area.
- 9 BE IT RESOLVED BY THE COUNCIL, THE GOVERNING BODY OF THE CITY OF
- 10 ALBUQUERQUE:
- 11 SECTION 1. The City Council makes the following Findings of Fact with
- 12 respect to the designation of the Menaul MR Area:
- 13 A. The Menaul MR Area is shown on the map attached hereto as Exhibit
- 14 A. The Menaul MR Area is located along Menaul Boulevard, between Interstate
- 15 25 and the North Diversion Channel. The geographic boundaries generally
- 16 includes properties along the Menaul Boulevard corridor between Interstate 25
- 17 and the North Diversion Channel, with Phoenix Avenue as a northern
- 18 boundary and Interstate 40 as the southern boundary.
 - В. The Menaul MR Area meets the definition of a blighted area as defined in Section 3-60A-4(F) NMSA 1978 of the MR Code. The presence of the following conditions is substantially impairing the sound growth and economic health and well-being of the City: (1) a substantial number of deteriorated or deteriorating structures; (2) deterioration of improvements; (3) a significant number of commercial or mercantile businesses have closed or significantly reduced their hours of operation due to the economic losses or loss of profit due to operating in the area; and (4) low levels of commercial activity or redevelopment.
 - C. The combination of the above stated factors is an economic and social burden and is a menace to the public health, safety, morals or welfare of the residents of Albuquerque, and the rehabilitation, conservation, redevelopment or development, or a combination thereof, of and in such area is necessary.

- New	Deletion
[Bracketed/Underscored Material]	Bracketed/Strikethrough Material] - Del

1	SECTION 2. In accordance with the requirements of Section 3-60A-8 NMSA
2	1978, the Council hereby designates the area that is described in Section 1.A
3	above, and shown in the official Menaul MR Boundary map attached hereto as
4	Exhibit A, to be a 'metropolitan redevelopment area' as defined by Section 3-
5	60A-4 (M) NMSA 1978 and finds it to be appropriate for a metropolitan
6	redevelopment project or projects. This area shall be referred to as the Menaul
7	MR Area to distinguish it from other metropolitan redevelopment areas.
8	SECTION 3. The MRA of the City is hereby authorized and directed to
9	prepare a Metropolitan Redevelopment Plan, as defined by Section 3-60A-4 (N)
10	NMSA 1978, for the Menaul MR Area, which, without limitation, shall: (1) Seek
11	to eliminate the problems created by the blighted conditions of the area; (2)
12	Conform to and coordinate with the Albuquerque/Bernalillo County
13	Comprehensive Plan, and any other applicable plans or policies; and (3) Be
14	sufficient to indicate the proposed activities to be carried out in the area,
15	including, but not limited to, any proposals for land acquisition,
16	redevelopment, improvements, rehabilitation and conservation and the plan's
17	relationship to definite local objectives respecting land uses, improved traffic
18	patterns and controls, public transportation, public utilities, recreational and
19	community facilities, housing facilities, commercial activities or enterprises,
20	and other public improvements.
21	SECTION 4. SEVERABILITY CLAUSE. If any section, paragraph, sentence,
22	clause, word or phrase of this resolution is for any reason held to be invalid or
23	unenforceable by any court of competent jurisdiction, such decision shall not
24	affect the validity of the remaining provisions of this resolution. The Council
25	hereby declares that it would have passed this resolution and each section,
26	paragraph, sentence, clause, word or phrase thereof irrespective of any
27	provisions being declared unconstitutional or otherwise invalid.
28	
29	
30	
31	

EXHIBIT A - PROPOSED MENAUL METROPOLITAN REDEVELOPMENT AREA BOUNDARY





CITY OF ALBUQUERQUE MENAUL DESIGNATION REPORT

EXHIBIT B DECEMBER 1, 2021



This page intentionally left blank.

1.1 INTRODUCTION

The proposed Menaul Metropolitan Redevelopment Area (MRA) is located along Menaul Boulevard, between Interstate 25 and the North Diversion Channel. The geographic boundaries of the MRA (see map below) were determined through the recently adopted Menaul Redevelopment Study (Phase 1) completed by Consensus Planning on behalf of Albuquerque City Council Services and Councilor Diane Gibson. The larger study area was bounded by Candelaria Road on the north, Interstate 40 on the south, San Mateo Boulevard on the east, and Interstate 25 on the west. The proposed MRA is a smaller subarea within the study area and is based on a finding that there is a disproportionate number of distressed properties and blighted conditions within that subarea, and in need of assistance to improve its existing economic and physical conditions. Once the Designation Report is adopted by City Council, the third and final phase of this project will include the creation of an MRA Plan that will identify opportunities for public and private partnerships and investment to improve the MRA.

The Menaul Redevelopment Study was adopted by City Council in November 2021, and included data research and analysis, documentation of existing conditions within the study area, development

and distribution of a business owner survey, real estate market research, and the development of recommendations for subsequent phases of the project. In addition to the survey, two public meetings were held as part of the planning process. A key recommendation of the study was the designation of an MR area for a portion of Menaul.

NEW MEXICO METROPOLITAN REDEVELOPMENT CODE

The MRA designation for Menaul Boulevard follows and is in compliance with the New Mexico Redevelopment Code (§3-60A-1 to 3-60A-48 NMSA 1978), which provides New Mexico cities with the powers to correct blighted conditions in areas or neighborhoods, which "substantially inflict or arrest the sound and orderly development" within the city. Designation of a Metropolitan Redevelopment Area (MRA) must be based on a finding of "blighted" conditions, as defined in the New Mexico Metropolitan Redevelopment Code. The criteria set by the Metropolitan Redevelopment Code for a "blighted" area includes both physical and economic conditions. A blighted area must be found to have one or more conditions, including:

- Deteriorated structures;
- Defective street layout;
- Faulty lot layout;
- Unsanitary or unsafe conditions;



PROPOSED MENAUL METROPOLITAN REDEVELOPMENT AREA BOUNDARY

EXHIBIT B

- Deterioration of site improvements;
- Tax or special assessment delinquency;
- Improper subdivision;
- Lack of adequate housing;
- Impractical planning and platting; or
- Low levels of commercial or industrial activity or redevelopment.

The Anti-donation Clause of the New Mexico Constitution (Article IX, Section 14) prohibits state and local governments from providing public funds that benefit private interests. The New Mexico Redevelopment Code provides an exception to the Anti-donation Clause through the designation of a MRA and adoption of an MRA Plan allowing local government to:

- Sell, lease, or dispose of public assets;
- Enter into public/private partnerships;
- Carry out MRA projects;
- Invest in MRA project funds; and
- Issue bonds and/or loans.

The New Mexico Redevelopment Code does not grant a local government the power of eminent domain.

METROPOLITAN REDEVELOPMENT AGENCY ORDINANCE

The Albuquerque City Council adopted the Metropolitan Redevelopment Agency Ordinance in 1994 (§§ 14-8-4-1, et seq., ROA 1994). Through this ordinance, the City Council has been granted the power and authority to declare an area blighted. The Menaul Designation Report has been prepared and submitted for review by the ADC and the City Council in accordance with the enabling ordinance.

The Albuquerque Development Commission (ADC) was created as a 5-member advisory board to the City Council for recommendations regarding the existence, extent, and eligibility of appropriate areas of Albuquerque to be declared blighted. It has the authority to approve the sale of land within a designated MRA that is covered by a MRA Plan; approval of project plans and inducement resolutions for private purpose bonds; and review economic development strategies submitted by the Office of Economic Development. The ADC meets on a monthly basis.

2. FINDINGS

The planning process conducted during the first two phases of the Menaul Redevelopment project revealed blighted conditions exist in the proposed Menaul area. As documented in the Menaul Redevelopment Study and this Designation Report, blighted conditions include deteriorated structures; deterioration of site improvements; and low levels of commercial or industrial activity or redevelopment. Within these categories, there is ample evidence of business closures, lack of ongoing investment, and disinvestment. The planning process also revealed a strong frustration expressed by business owners regarding the lack of City investment in the area and high rates of crime and vandalism. The Menaul area is at a crucial crossroads; if the trend continues, the City can expect blighting conditions and disinvestment to worsen. If action is taken to correct these conditions, the Menaul area will once again be a healthy and thriving commercial corridor with new and expanded businesses and opportunities for redevelopment.



EXISTING LAND USE

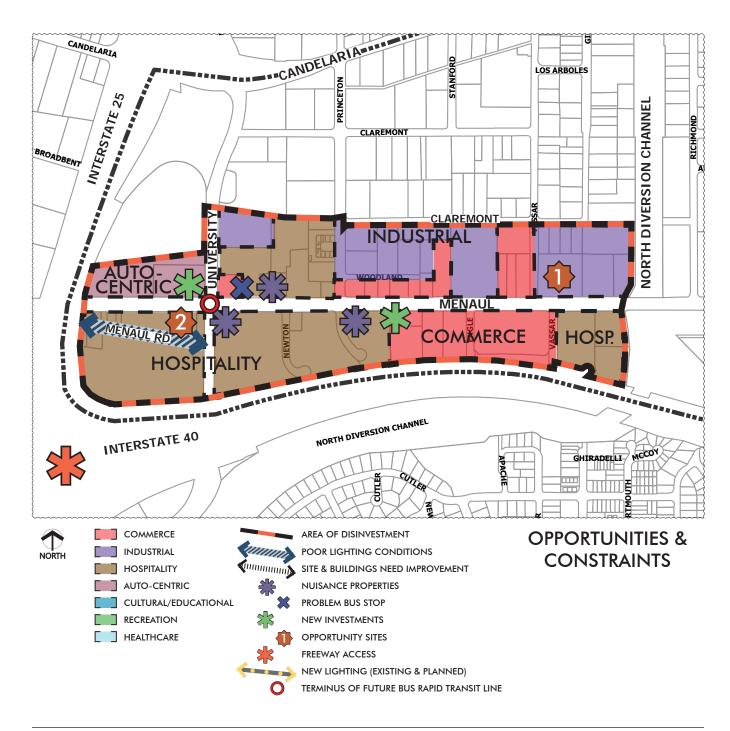
As part of the larger Menaul Redevelopment Study, a existing land use survey was conducted by Consensus Planning on May 6-7, 2021, to determine the baseline of business activity and the location and extent of vacant land and buildings that may be contributing to blight and disinvestment in the study area. This analysis assisted in determining the proposed MRA boundary contained in this Designation Report. The map below illustrates the existing land use within the proposed MRA.



OPPORTUNITIES & CONSTRAINTS

The larger Menaul Redevelopment Study also contained an Opportunities and Constraints analysis that identified existing conditions, including general land use categories, nuisance properties, problem bus stops, areas of disinvestment, poor lighting

conditions, etc. The proposed MRA boundary was included in the Opportunities & Constraints analysis, referenced as an "area of disinvestment". The map provided below illustrates the Opportunities and Constraints analysis relative to the proposed MRA only.



3. BLIGHTED CONDITIONS

Pursuant to the New Mexico Redevelopment Code (§ 3-60A-7, NMSA 1978), certain conditions must exist in an area in order for it to be designated as a Metropolitan Redevelopment Area (MRA). The following blighted conditions have been documented in the Menaul Redevelopment Study and are summarized in this section. It should be noted that not every property within the proposed MRA exhibit these conditions; however, there is a concentration of properties that are experiencing these issues and if action is not taken soon, it is anticipated that the area will continue to experience disinvestment and further deteriorate.

DETERIORATED STRUCTURES

The Menaul corridor is one of Albuquerque's oldest commercial corridors. It has been home to a wide range of commercial retail and service businesses, hotels and motels, offices, and light industrial development. However, there are numerous buildings and structures throughout the Menaul area that are vacant and deteriorating through a variety of factors, including lack of ongoing investment and disinvestment, crime issues, and to some extent, access changes to the Interstate system. Several of the buildings were previous restaurants, are boarded up, and have been vandalized, including the Little Anita's at the southeast corner of University Boulevard and Menaul Boulevard, The Range Cafe at 2200 Menaul Boulevard, and the Village Inn at 2017 Menaul Boulevard. Other notable structures that have long been vacant and continue to deteriorate include the cluster of buildings starting on the southwest corner of University Boulevard and Menaul Boulevards and moving westward to Fairfield Drive.



Vacant and deteriorated structures, above: Little Anita's; Right: Village Inn, Range Cafe, Krav Maga, and warehouse building.









DETERIORATION OF SITE IMPROVEMENTS


Many of the same factors that have led to the deterioration of structures have also contributed to the deterioration of site improvements over time. This is not just related to vacant buildings; rather, these conditions can be found on vacant and occupied properties within the Menaul area. The combination of deteriorated buildings and site conditions have in many cases rendered these properties outdated and unattractive in Albuquerque's current commercial marketplace. These conditions can be found throughout the Menaul area and include the accumulation of trash, weeds, and inoperable vehicles; damaged and missing signage; damaged pavement; missing sidewalks; missing street trees and parking lot landscape, and graffiti, as shown in the photos on this and the following page. The deterioration of site improvements is not limited to private property; it also includes conditions within the public rights-ofway, such as bus stops, sidewalks, and streets.



















LOW LEVELS OF COMMERCIAL OR INDUSTRIAL ACTIVITY OR REDEVELOPMENT

As noted above, there are numerous closed commercial buildings and vacant lots along the Menaul corridor that signal a decreased and low level of commercial activity. For lease and for sale signs can be found throughout the corridor.

Retail activity in the study area is anchored by aging hotels and motels that are not connected to major activity centers and are struggling with a steep increase in crime and vandalism. Restaurant closures along the Menaul corridor have decreased the number of dining options within walking or short driving distance from the hotels and extended stay properties in the Menaul area.

As noted in the Phase 1 Menaul Redevelopment Study, the lease rates in this area are well below the average for the Albuquerque retail submarkets. Commercial activity is heavily influenced by safety issues and challenges with homeless people. The combined lack of ongoing investment in these aging retail properties, lack of major activity generation, and safety issues have made the Menaul corridor less desirable for commercial development. Current business owners in the Menaul area have expressed a strong level of frustration with the existing conditions, indicating that if left unchanged, they may consider divesting in the area by selling their properties.









4. PUBLIC PARTICIPATION

Public participation and input were provided during the first phase of the project via an online business owner survey, two virtual public meetings, and presentations at the Land Use, Planning, and Zoning (LUPZ) meeting and City Council in November 2021. Consensus Planning and Council Services staff also made a presentation at a Midtown Business Association meeting.

The survey results revealed deep concerns expressed by the participants in the survey and the public meetings regarding crime issues, transients/homelessness, lighting, and graffiti removal. Proximity to Interstate 25 and Interstate 40 and overall visibility of the area were cited as primary benefits to having a business in the study area.

A presentation of the draft Menaul Redevelopment Study at the second public meeting included the geographic boundary of the proposed MRA, a list of recommendations for improving the area, and identification of opportunity sites that will be carried through to and expanded upon in the MRA Plan. The survey results and details regarding the public meetings are provided in the Menaul Redevelopment Study.

A public meeting will be scheduled specifically related to the proposed designation of the MRA. The meeting will occur after introduction of the Designation Report to the City Council on December 6, 2021 and before the meeting of the ADC.